

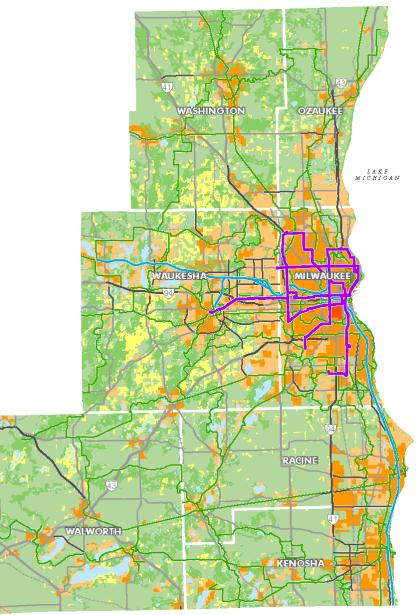
One Region, Focusing on Our Future

TRANSPORTATION, PUBLIC WORKS, AND TRANSIT COMMITTEE May 8, 2019

VISION 2050: A Plan for the Region

- Land Use Component
- Transportation Component
 - Public Transit
 - Bicycle and Pedestrian
 - Transportation Systems Management (TSM)
 - Travel Demand Management (TDM)
 - Arterial Streets and Highways
 - Freight Transportation





Comparing to Our Peer Regions

- □ The Region ranks as one of the:
 - Slowest growing in employment, population, and income
 - **Highest in racial disparities** in education, income, poverty
 - Lowest in levels of highway congestion and travel delay

without rapid transit

Highest in transit service decline

The Region is one of the few metro areas







3

Extensive Involvement in Plan Development

- 9 advisory committees representing the 7 counties and 148 cities, villages, and towns in Southeastern Wisconsin and State and Federal governments
- 82 public workshops with
 1,600+ unique attendees
- 1,400+ people used interactive web tools to provide input
- 1,500+ residents were interviewed in a preference survey



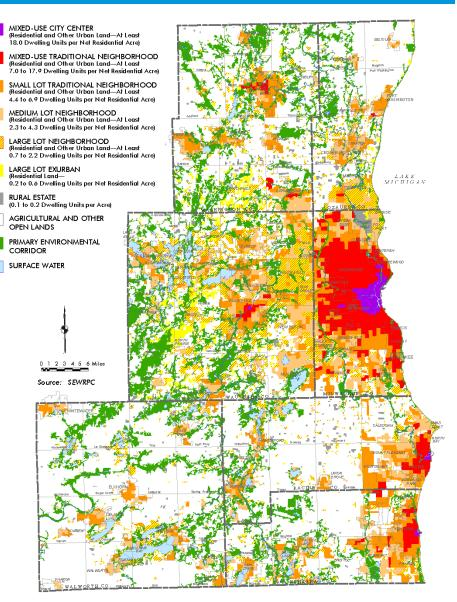
- 15,000+ households participated in a household travel survey
- 8 community partners assisted in gathering input from minority communities, low-income communities, and people with disabilities
- 9 task forces focused on specific topics

Land Use

- Key Recommendations
 - Focus new urban development in Region's urban centers
 - Reverse trend in declining density and provide a mix of housing types and uses
 - Create TOD near major transit stations








Land Use (continued)

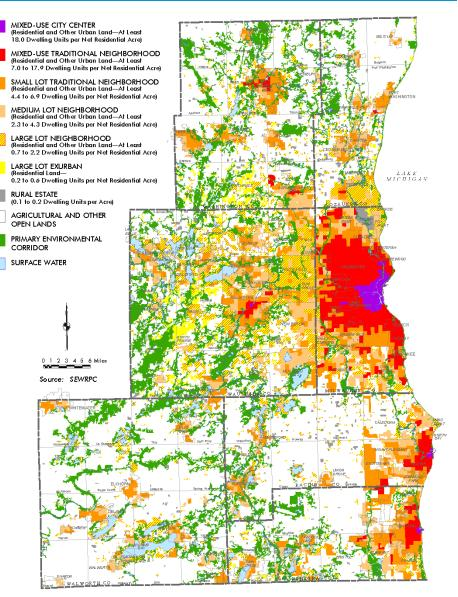
- Key Recommendations (continued)
 - Preserve primary environmental corridors
 - Preserve productive agricultural land

VISION

One Region, Focusing on Our Future

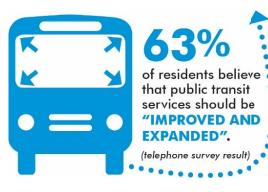
 Preserve areas with high groundwater recharge potential



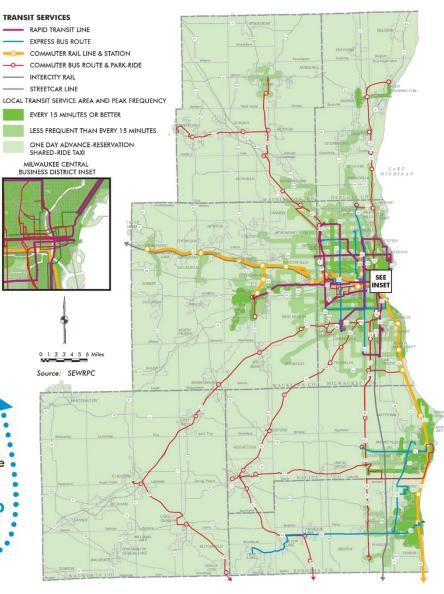


Public Transit

- Key Recommendations
 - Develop rapid transit network
 - Improve existing express bus service and add service in new corridors
 - Increase frequency and expand service area of local transit
 - Improve and expand commuter bus services
 - Develop commuter rail







Bicycle and Pedestrian

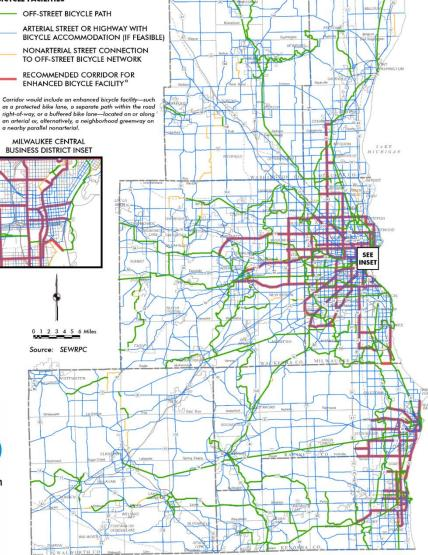
- Key Recommendations
 - Expand on-street bicycle network as surface arterial system is resurfaced and reconstructed
 - Implement enhanced bicycle facilities in key regional corridors
 - Expand off-street bicycle path system to provide a well-connected regional network

of workshop attendees in Fall 2015 said it was "VERY IMPORTANT" to provide bicycle facilities in the Region.



(compared to 31% "Somewhat Important" and 7% "Not Important")





Arterial Streets and Highways

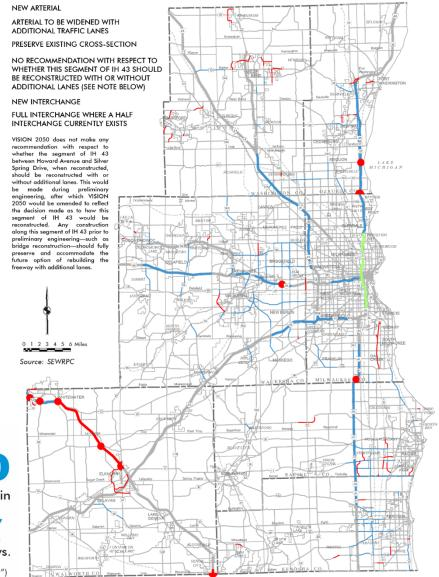
Key Recommendations

- Keep Region's arterial street and highway system in a state of good repair
- Incorporate complete streets concepts
- Strategically expand arterial capacity to address residual congestion
 - 7% recommended for widening (blue)
 - 2% new facilities (red)





(compared to 34% "Somewhat Important" and 20% "Not Important")



Freight Transportation

- Key Recommendations
 - Pursue development of a new truck-rail intermodal facility in or near Southeastern Wisconsin
 - Improve accommodation of oversize/overweight shipments to, from, and within Southeastern Wisconsin
 - Construct Muskego Yard bypass
 - Address congestion and bottlenecks on regional highway freight network



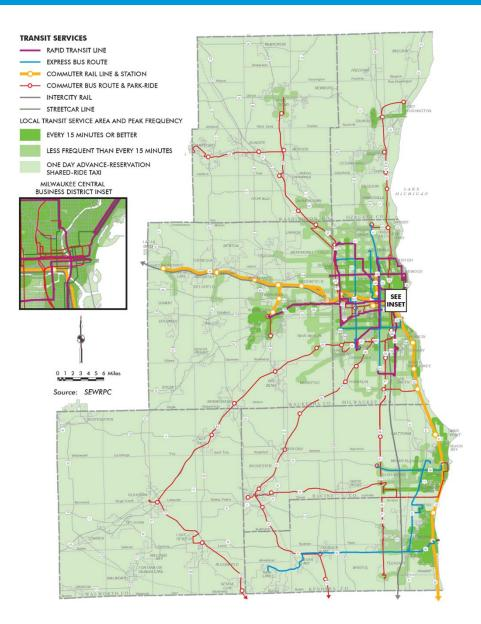


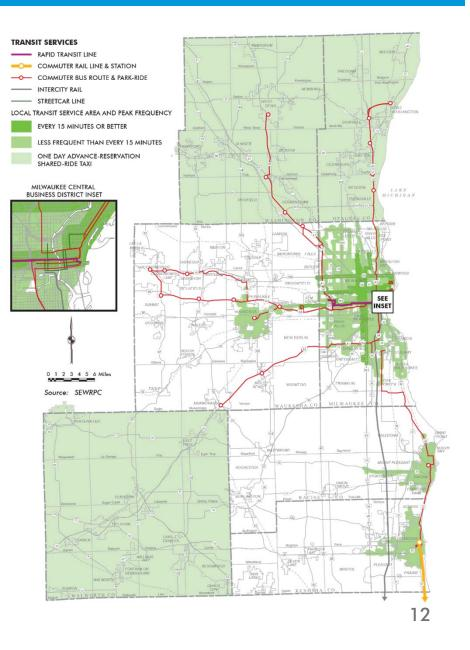
Fiscally Constrained Tranportation Plan

- The Fiscally Constrained Transportation Plan (FCTP) is the "funded" portion of VISION 2050
- Given recent State budgets and longstanding limitations on local funding, the FCTP can't include a number of the transportation investments recommended in VISION 2050

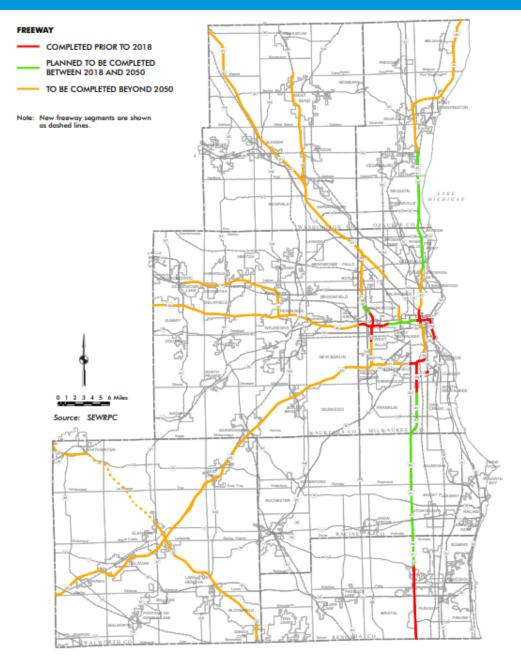


FCTP – Transit Impacts



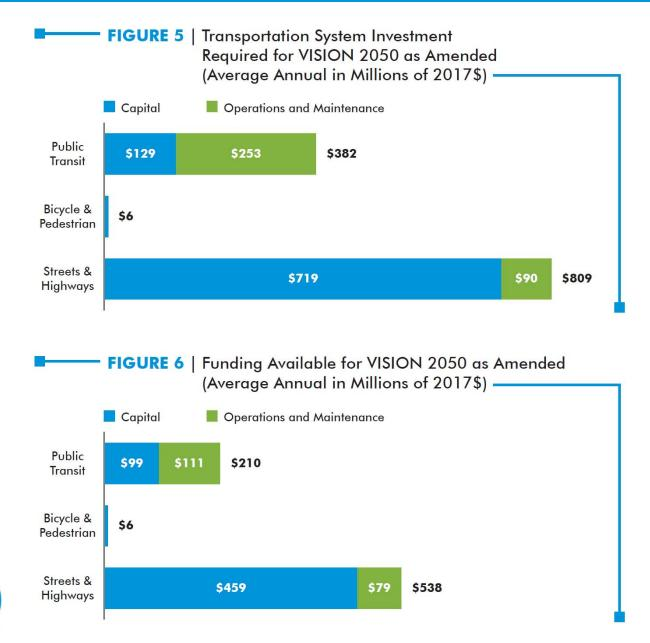


FCTP – Freeway Impacts





Estimated Funding Shortfall





THANK YOU

VISION2050SEWIS.ORG



SEWRPC.ORG

