Parcel 5 MacArthur Square Easement Area

Formerly the Milwaukee Public Museum Pioneer Village Exhibit – Intergovernmental Cooperation Agreement between the City of Milwaukee and Milwaukee County







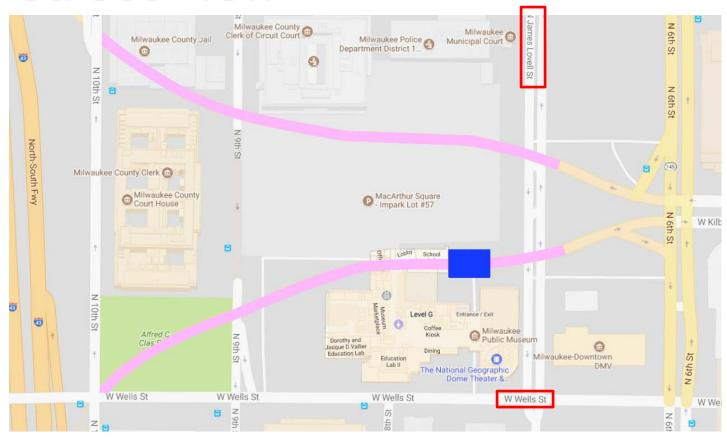
Aerial View



Legend:

Blue Shading: Former Pioneer Village Location

Street View

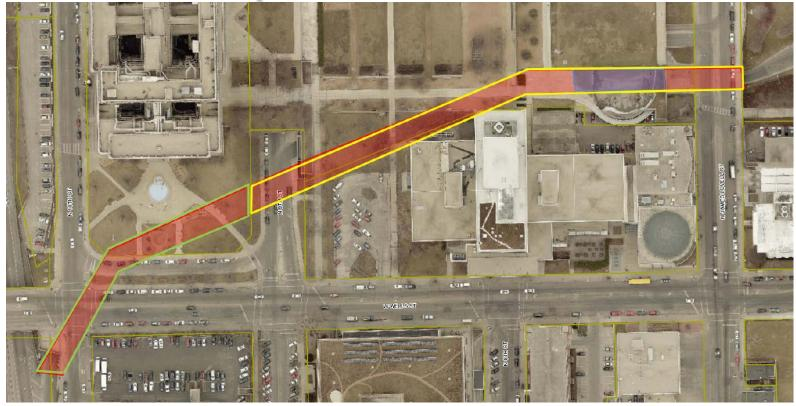


Legend:

Pink Shading:Tunnels

Blue Shading: Former Pioneer Village Location

Ownership Extents



Legend:

Red Shading: Approximate location of South Kilbourn Tunnel (I-43 Exit Ramp-EB)

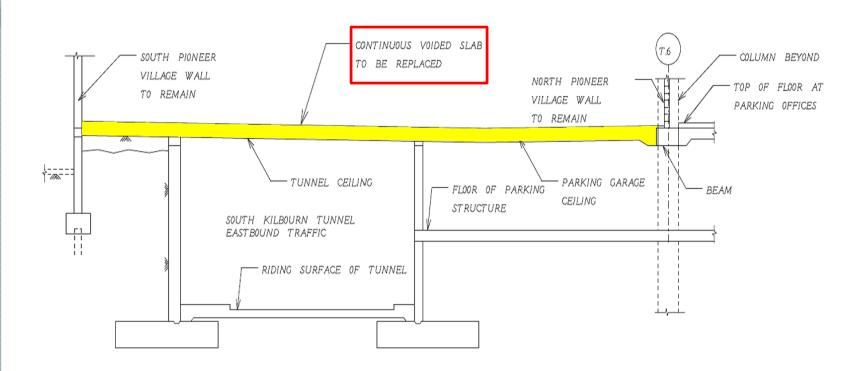
Green Outline: State-owned portion of the tunnel per 1967 agreement

Yellow Outline: City-owned portion of the tunnel under City Right-of-Way (east side of James Lovell to west side of 9th Street)

Blue Shading: Location of former Pioneer Village over tunnel; easement agreement between the City of Milwaukee and Milwaukee County from 1976

Existing Structure Cross Section

Looking West



Top Photos



Underside (Tunnel and Parking Garage Ceiling) Photos







Upper Left: South Kilbourn Tunnel ceiling at voided slab, netting installed in the outline in 2010 to catch falling concrete debris.

Upper Right: Close up of concrete failure at voided slab in tunnel ceiling with netting.

Lower Left: Parking Garage ceiling has large cracks and leaking water.

Alternatives

- Development plans are currently conceptual. (MacArthur Square Design Charette prepared by PDI/GRAEF dated I/21/2009 and Milwaukee Comprehensive Plan prepared by DCD dated October 2010)
 - Proposed ideas do not remove the deteriorated slab. Plans maintain the tunnels and expand the existing garage around the existing entrance/exit ramps to I-43.
 - WisDOT required freeway ramps remain for all concepts.
- Voided slab structures are not easily repaired and cannot be patched. Other options for temporary repairs will only last for approximately 7-10 years and will continue to allow deterioration of the voided slab causing greater future replacement costs.