Milwaukee County Parks Emerald Ash Borer Informational Update Spring 2014



Land Resources

- Asphalt
 - Roads 64 Miles
 - Parking Lots 131
 - Park Paths 112 Miles
- Playgrounds 113 Units
- Trails
 - Oak Leaf Trail 118
 Miles
 - Hiking Trails 44
 Miles

- Natural Areas Management 9,000 Acres
- Major Landscaping
- General Construction
- Catch BasinMaintenance and Repair
- Forestry Management

Forestry Management

- Nursery Operations
- Tree Plantings
- Insect or Disease Treatment
- Pruning
- Removal
- 1.5 Million Trees in Milwaukee County Parks

Ash Trees Population

• <u>356,000</u> -Ash Trees in Milwaukee County Parks 15,000 acres

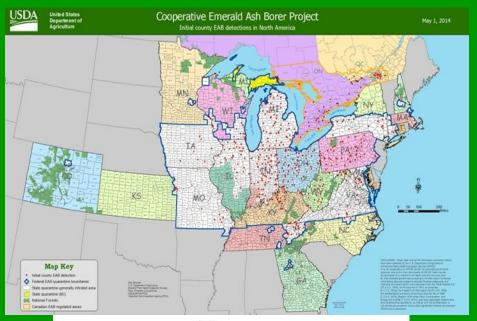
• 24 % - of all Park Trees are Ash

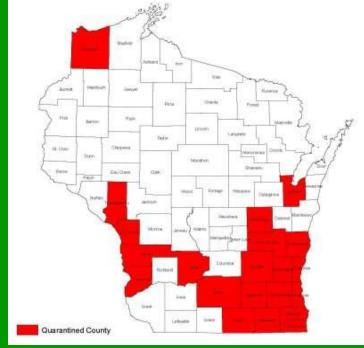
• 42,000 - Medium to Large trees in our 6,000 acres Actively Managed Parkland

Confirmed EAB Locations

In Milwaukee County

- Brown Deer
- Cudahy
- Franklin
- Greendale
- Greenfield
- Milwaukee
- Oak Creek (2009)
- South Milwaukee (N)
- Wauwatosa (N)
- West Allis (N)





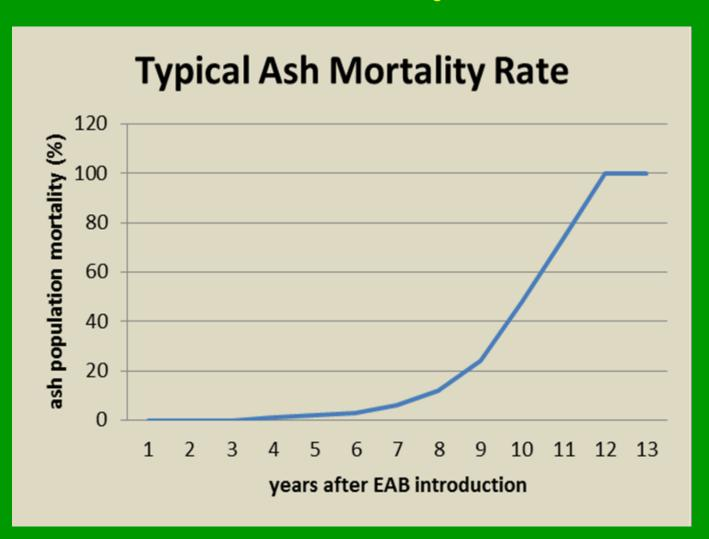
27th Street and Oakwood Road, Oak Creek, WI



27th Street and Ryan Road Oak Creek, WI



Ash Mortality Rate



Mechanized Tree Removal



Milwaukee County Ash Utilization





Partners

- All Milwaukee County Municipalities
- Other communities of Southeastern WI
- MMSD
- WE Energies
- The Park People

- Friends Groups
- WI DNR
- WI DATCP
- US APHIS
- Individual Citizens
- Private Companies in the Wood and Lumber Industry

THANK YOU

ANY QUESTIONS?