



Milwaukee County Board

Transportation, Public Works, and Transit Committee

October 23rd, 2013

Roberto Gutierrez, P.E.- WisDOT Ryan Luck, P.E. - WisDOT Claudia Peterson - WisDOT



Today's presentation

- Overview of Zoo IC project
- Current work
- Work starting this fall
- Work starting next fall
- Wrap-up and Q&A



Burleigh Street Center Street Mayfair Mall North Avenue Milwaukee County Wauwatos Grounds Watertown Plank Road Milwaukee Milwaukee Regional County Medical Center Research Park Wisconsin Avenue {18} Bluemound Road Milwaukee (**ZOO** interchange Wisconsin State Fair Greenfield Avenue West Allis Union Pacific Railroad Lincoln Avenue

Project Overview

- Junction of I-94, I-894 and US 45; ~350,000 vehicles/day
- 9 miles of freeway
- 66+ structures
- \$1.7 billion project
- Major Construction
 2013 2018



What is included

- Six service interchanges
 - North Avenue
 - Watertown Plank Road
 - Bluemound Road
 - 84th Street
 - WIS 100
 - Greenfield Avenue
- Major arterial roadways
 - WIS 100
 - Watertown Plank Road
 - Glenview Avenue

Why rebuild the Zoo Interchange

- Safety averages
 nearly three crashes
 per day
- Infrastructure and design – aging infrastructure and outdated design
- Congestion busiest interchange in state





Core - existing





New Interchange



A 3D view of the planned Zoo Interchange core – looking northeast

interchange 2012, 2013, 2014 Center 2015, 2016, 2017 2017, 2018 Greenfield Park

Construction Staging Through 2018

- 2013 2014: build key arterials first – The Box
- 2013 2015: build local road bridges to lengthen spans over freeway
- 2015 2018: bulk of the freeway/ core interchange work

WATERTOWN PLANK RD.

Wisconsin Ave Bluemound Rd Milwaukee County Zoo Schlinger Ave *not to scale

WIS 59 (GREENFIELD AVE.)

"The Box"

- Local roads surrounding the Core
- Build in 2013 & 2014
- To keep local traffic flowing during major freeway construction



WIS 100 (MAYFAIR RD.)

Significant challenges

- Core of the interchange long term closures
- Mainline keeping traffic moving and the communities open for business
- Railroad bridges avoiding detours of rail traffic, impacts to freeway operations during construction
- Keep local street system operating



Construction goals

- On time
- On budget
- Build it with the community
- Keep routes open for business
- Build it safely





Today's presentation

- Overview of Zoo IC project
- Current work
- Work starting this fall
- Work starting next fall
- Wrap-up and Q&A



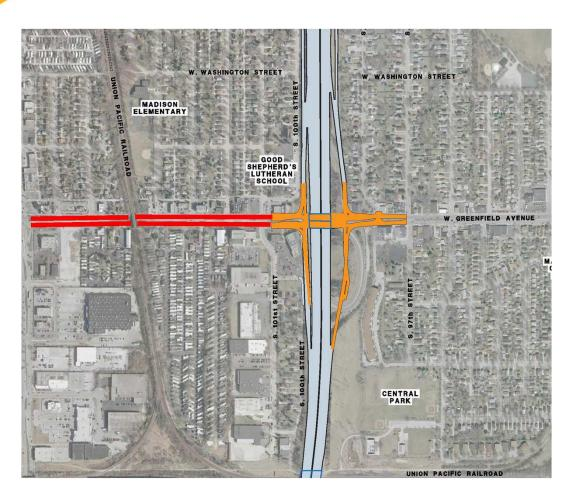
WIS 100 (Mayfair Road)

- Additional lane in each direction from I-94 through Watertown Plank Road
- Additional, longer turning lanes
- New signal at Wisconsin Avenue
- Lengthen railroad tunnel underneath Bluemound intersection
- Work to be completed this year





WIS 59 (Greenfield Avenue)



- Reconstruct from106th Street to 97th Street including the bridge over I-894
- Wider bridge with two left turn lanes at each freeway entrance ramp
- Work completed





Glenview Avenue

- Reconstruct from Bluemound to Wisconsin; add and lengthen turn lanes
- Work completed



Swan Boulevard



- New Swan Blvd. meets up with Innovation Drive signal
- Work to be completed this year
- Swan/Discovery to be a detour during Watertown Plank construction in 2014

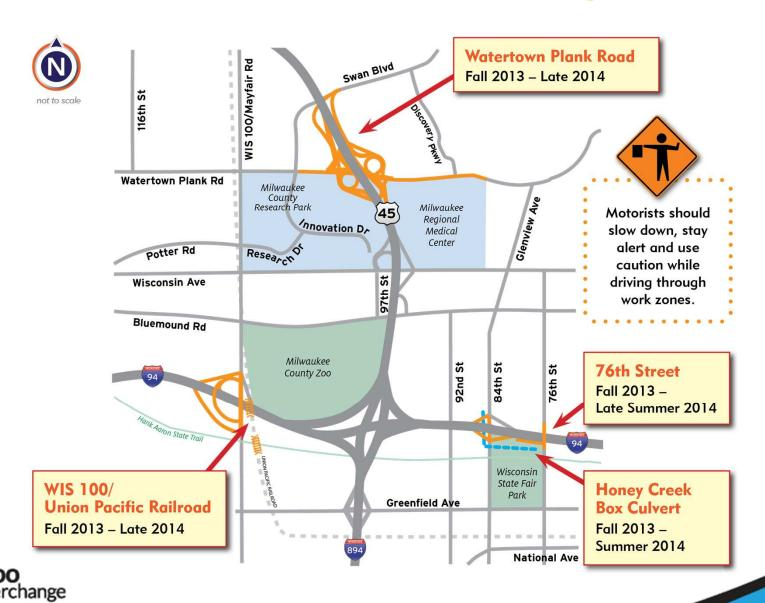


Today's presentation

- Overview of Zoo IC project
- Current work
- Work starting this fall
- Work starting next fall
- Wrap-up and Q&A



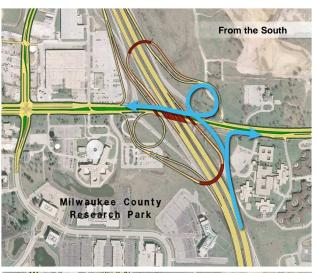
Starting This Fall

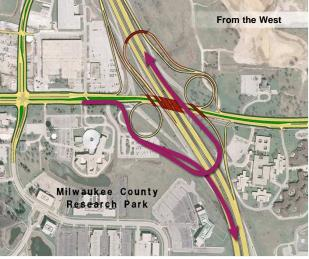


Watertown Plank Road











Watertown Plank Road Construction Staging





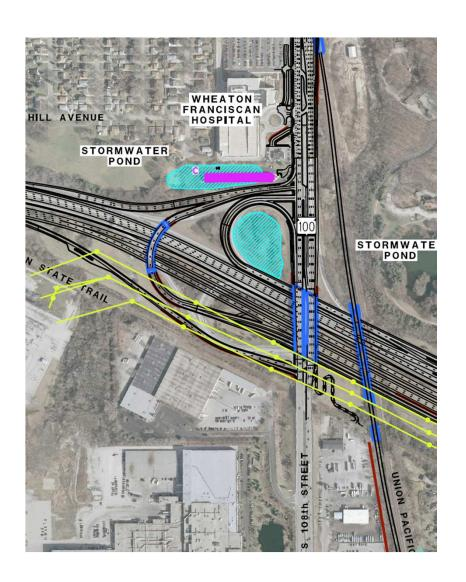
Watertown Plank Road





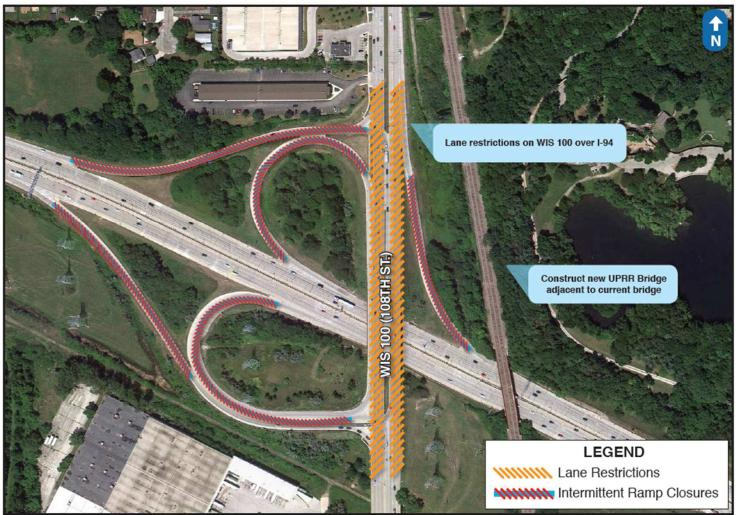


WIS 100 & UPRR Bridges



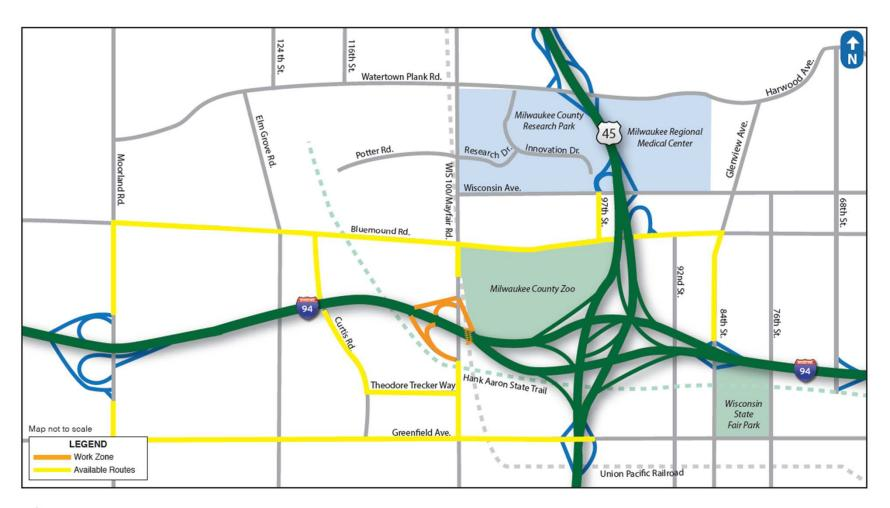


WIS 100 & UPRR Bridges Construction Staging



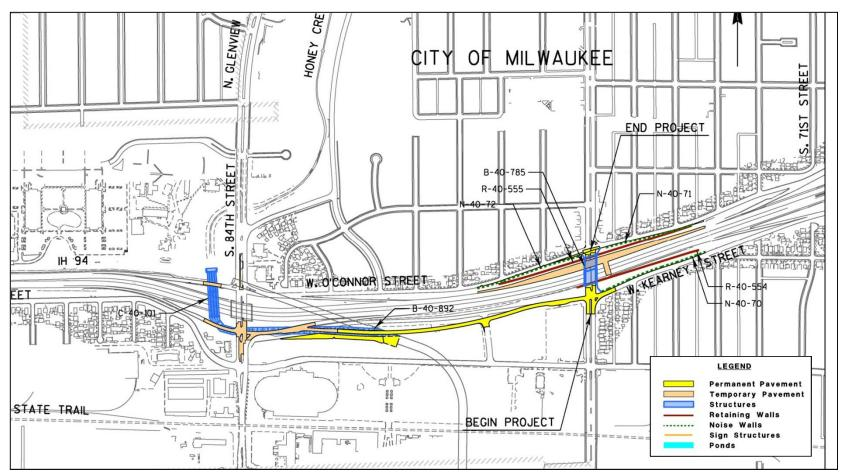


WIS 100 & UPRR Bridges Available Routes

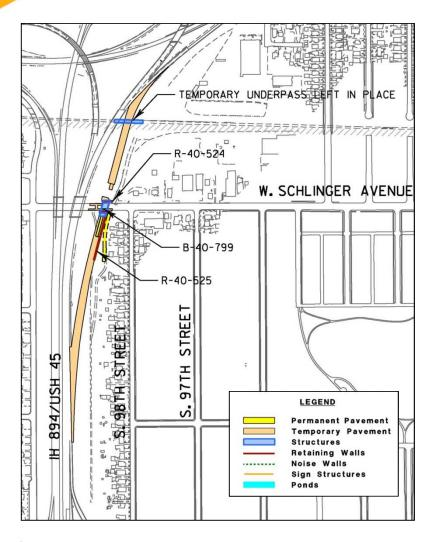




76th Street Bridge Honey Creek Box Culvert







76th Street Bridge Honey Creek Box Culvert

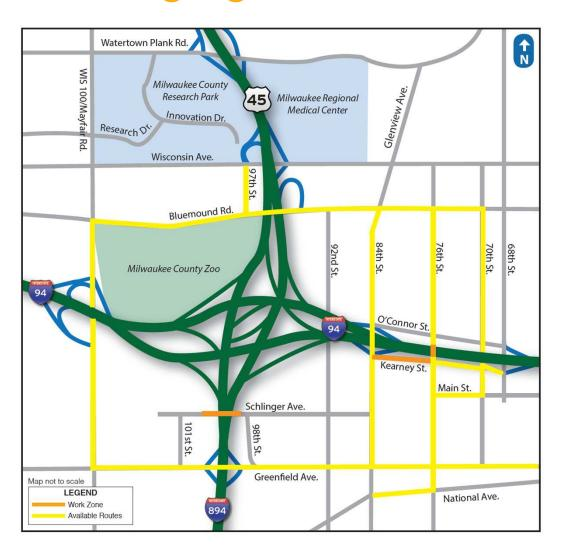


76th Street Bridge Staging and Available Routes



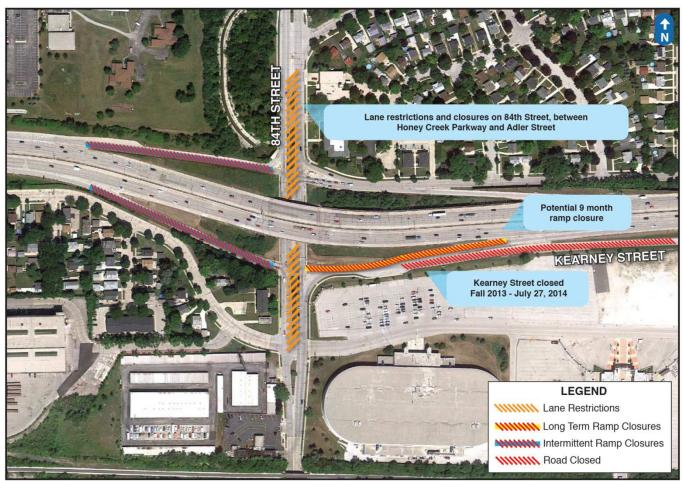


76th Street Bridge Staging and Available Routes





Honey Creek Box Culvert Staging and Available Routes





Honey Creek Box Culvert Staging and Available Routes





Today's presentation

- Overview of Zoo IC project
- Current work
- Work starting this fall
- Work starting next fall
- Wrap-up and Q&A

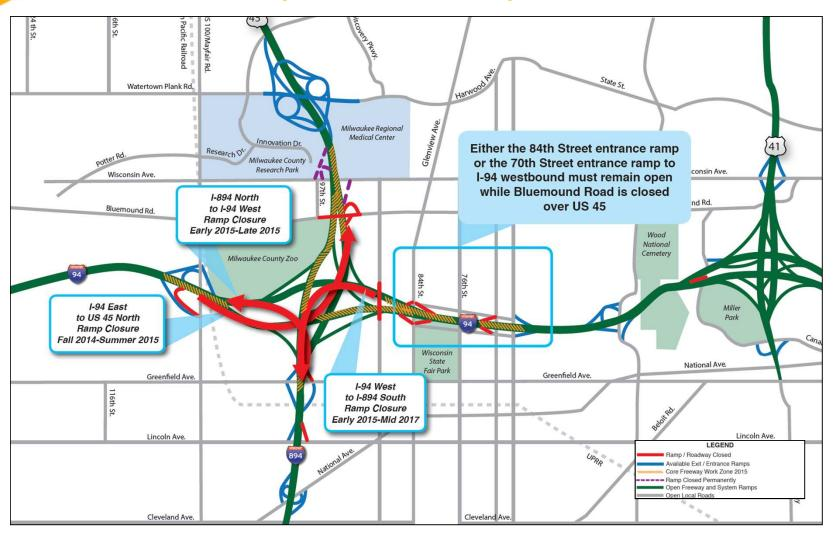


Milwaukee Ave **ZOO** interchange 2012, 2013, 2014 Watertown Plank Rd 2015, 2016, 2017 Watertown Plank Rd 2017, 2018 100 Potter Rd Jacobus Park Wells St Wisconsin Ave Wisconsin Ave Wisconsin Ave Bluemound Rd Bluemound Rd 18 Bluemound Rd 18 181 Cannon Chippewa Park Milwaukee County Zoo City Park 100 Schlinger Ave Theodore Trecker Way Rainbow Park 894 108th St La Follette Park 181 Wisconsin 45 State Fair Park Greenfield Ave **Greenfield Ave** Greenfield Ave 59 59 59 Greenfield Park Golf Course 45 100 **Greenfield Park** Lincoln Ave Lincoln Ave 181

Starting Fall 2015

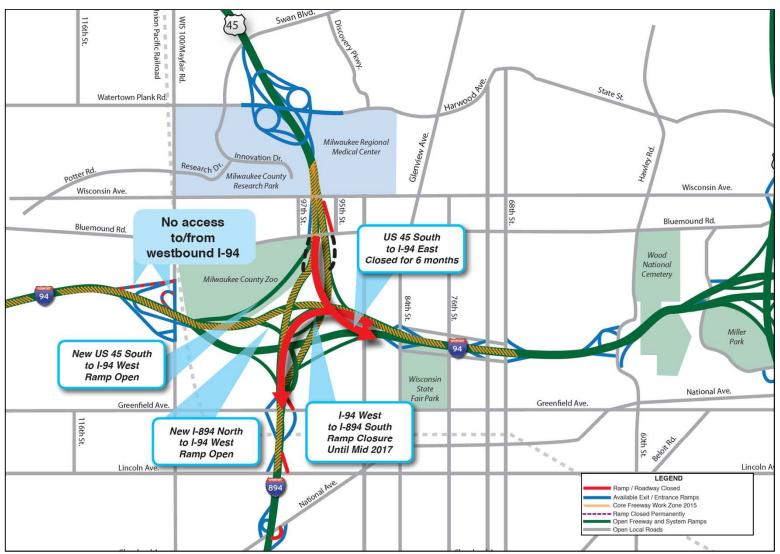


System ramp closures 2015





System ramp closures 2016 – 2017





Budget and financing

- State and federal dollars
- Key component of southeast freeway system
- \$486 million in the current biennium budget for the Zoo Interchange
- Continuation dependent on future state budgets










Public Information Tools

- Project Newsletter
- Hard print specific to neighborhoods/businesses
- Construction get around guides
- www.zoointerchange.wi.gov
- One-on-one meetings
- E-mail blasts
- Media
- Social media
- In this together business outreach





How to stay up to date

- Web: www.zoointerchange.wi.gov
- 511: <u>www.511wi.gov</u>
- Facebook: Wisconsin Zoo Interchange Project
- Twitter: https://twitter.com/WIZooIC
- Email: <u>zooicteam@gmail.com</u>
 - Roberto Gutierrez, Zoo Design Chief
 - roberto.gutierrez@dot.wi.gov
 - Ryan Luck, Zoo Construction Chief
 - ryan.luck@dot.wi.gov
 - Emlynn Grisar, WisDOT Communications Manager
 - emlynn.grisar@dot.wi.gov





Today's presentation

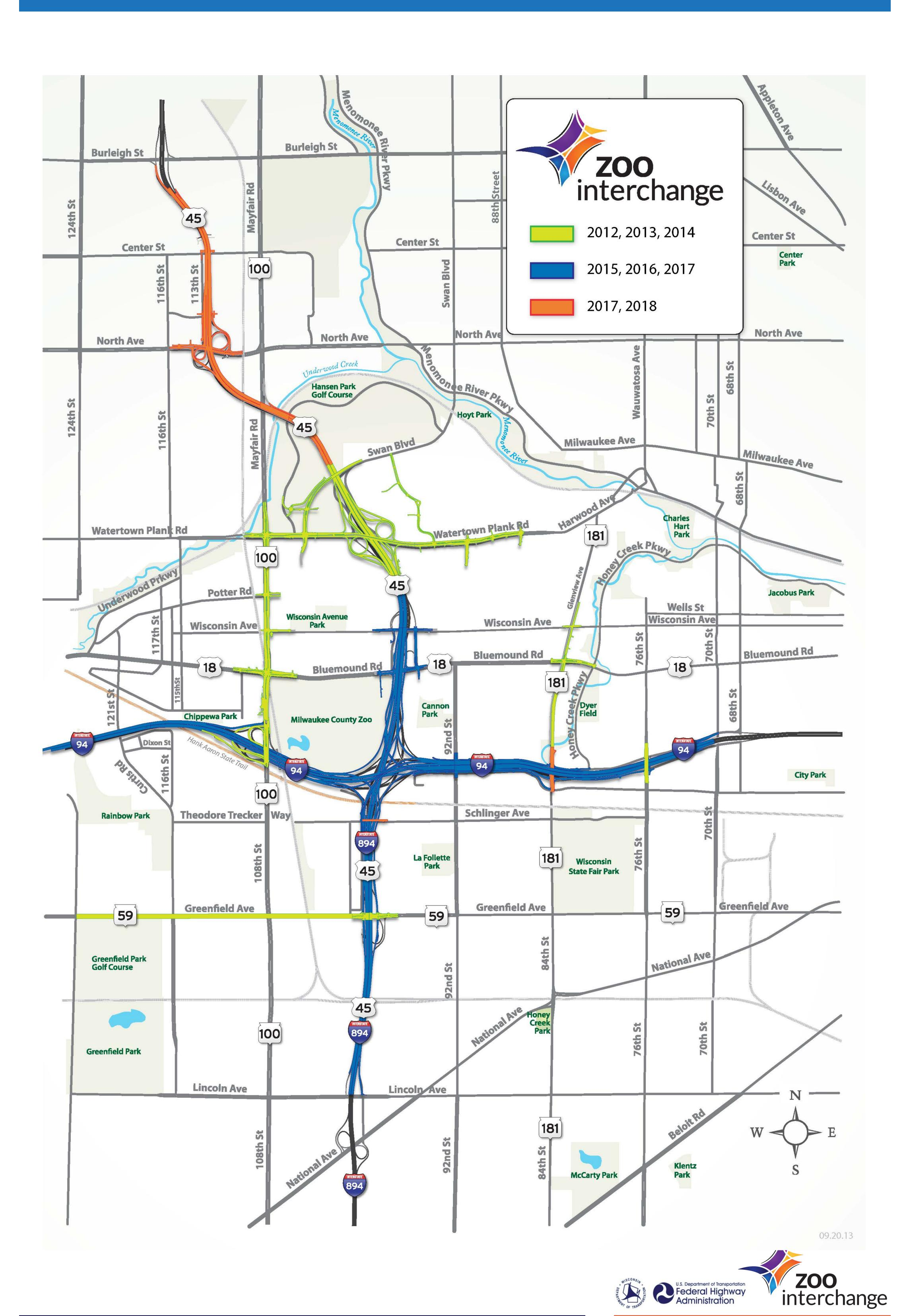
- Overview of Zoo IC project
- Current work
- Work starting this fall
- Work starting next fall
- Wrap-up and Q&A







Questions?

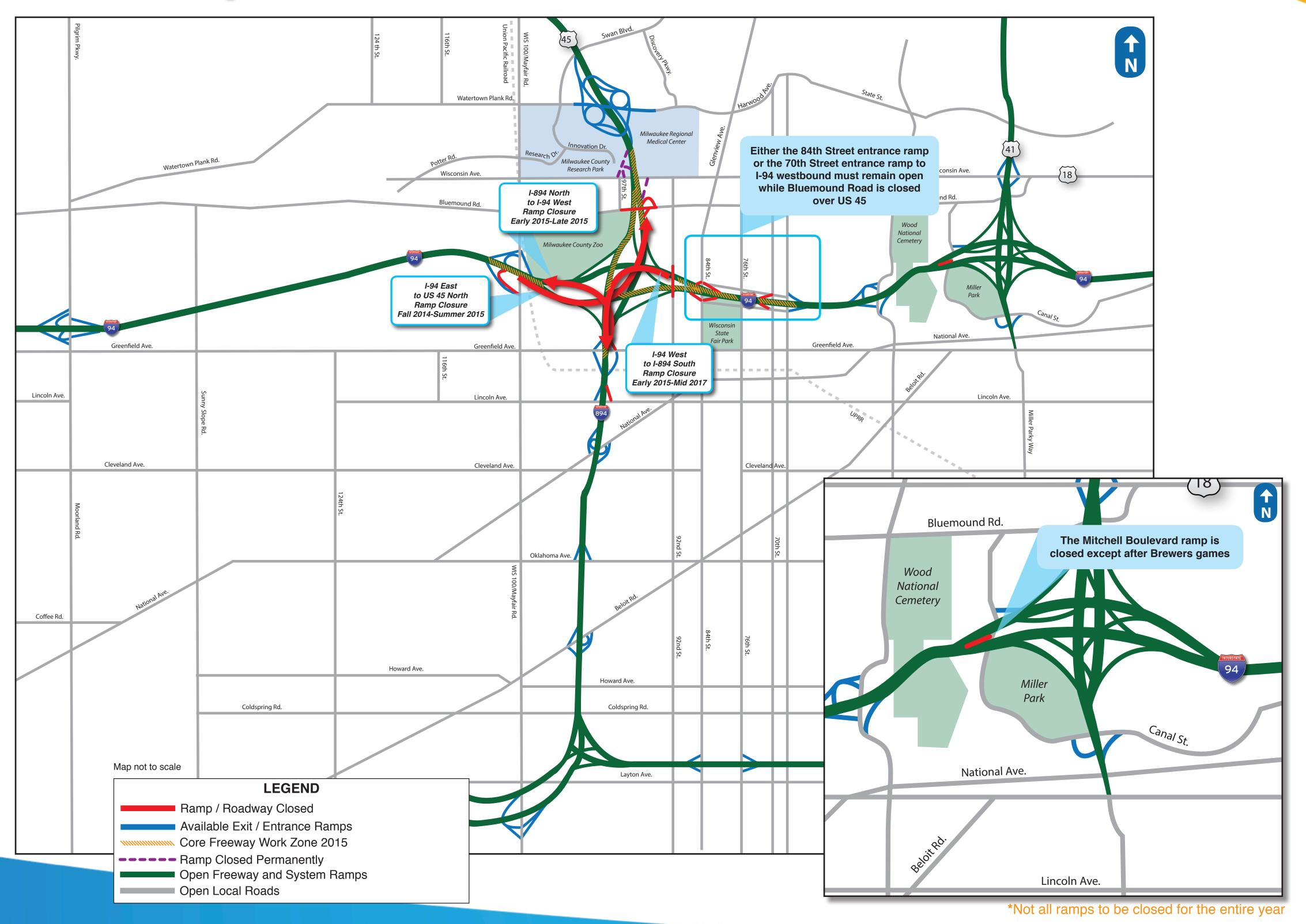








Anticipated Ramp Closures* Late 2014 - Late 2015



CONSTRUCTION FORECAST FOR 2014











Anticipated Ramp Closures* Late 2015 - Late 2016

