

# Recommendations

For the Future of Milwaukee's Downtown Lakefront

# **Committee Report**



#### **Recommendations:**

- 1. The redevelopment of the Downtown Transit Center
- 2. The reconfiguration of the Lincoln Memorial Drive/Michigan Street Intersection
- 3. The improvement of O'Donnell Park
- 4. The reconfiguration of the Lake Interchange
- 5. The installation of a bicycle/pedestrian lane to and over the Hoan Bridge
- 6. Increased accessibility and connectivity

# Long-Range Lakefront Committee

#### Preamble

We, the Long-Range Lakefront Planning Committee, do hereby accept and present to the Milwaukee County Board of Supervisors the following recommendations regarding the site and use of the Downtown Transit Center and O'Donnell Park and Parking Structure for long range planning for the development of the lakefront.

Brian Taffora, Director, Economic Development, Milwaukee County

David Drent, Executive Director, War Memorial

Daniel Keegan, Director, Milwaukee Art Museum

Michael Cudahy, Board Chairman,

Discovery World

Gerry Broderick, Supervisor, 33 District, Milwaukee County

Erbert Johnson, President Correction North Milwaukee State Bank

William Lynch, Chair, Lakefront Development Advisory Commission

Molly Gallagher, Board President, Betty Brinn Children's Museum

Rocky Marcoux, Commissioner, Department of City Development

Robert Greenstreet, Professor, Dean, University of Wisconsin - Milwaukee

Donald W. Layden, fr., Quarles & Brady, LLP, Milwaukee World Festival, Inc.

Nik Kovac, Alderman, 3<sup>rd</sup> District, City of Milwaukee

Sue Black, Chair Director, Department of Parks, Recreation and Culture, Milwaukee County



#### **Executive Summary**

After meeting for four months, gathering all necessary background information and considering a wide range of options for the development of the lakefront from Van Buren Street east to Lake Michigan and from Veteran's Park south to the Interstate 794 Interchange, specifically including the Downtown Transit Center, O'Donnell Park and other assets such as parkland and lakebed grant properties, the Committee recommends the following:

#### **Recommendations:**

- 1. The redevelopment of the Downtown Transit Center site into a multi-story, highvalue use more appropriate to its location at the lakefront.
- 2. The installation of a bicycle/pedestrian lane to and over the Hoan Bridge, connecting Downtown to southern Milwaukee for all modes of transportation.
- 3. The reconfiguration of the Lincoln Memorial Drive/Michigan Street intersection to provide an efficient and safe means of pedestrian conveyance, maintaining a balance with motorized transportation, and creating a revitalized front door to the city of Milwaukee.
- 4. The reconfiguration of the Lake Interchange ramps to free up valuable space for development and increase connectivity from Downtown and the Third Ward to the lakefront.
- 5. The continuation of O'Donnell Park in its current function in the short-term, while considering redevelopment options long-term.
- 6. **Increased accessibility** to and along the lakefront for all modes of transportation and greater connectivity to the City.

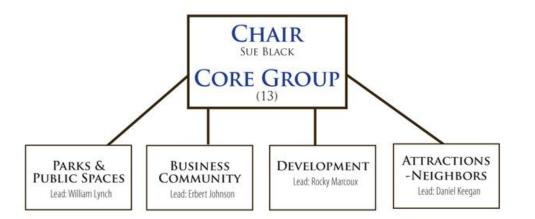
This Committee also recommends the development of a lakefront master plan to aid in the implementation of these recommendations and other areas some Committee members felt were important. This document should include a more detailed economic development and financial plan for the lakefront. The reduction of the seasonality of the lakefront should be one of the goals of the implementation of the master plan, creating a lakefront that draws visitors throughout the year.

With redevelopment, new businesses would be attracted to the area, which would draw new patrons to the lakefront. This redevelopment should also include a vision for parks and public spaces to create an attractive, innovative lakefront that improves the connectivity of Downtown and the lakefront. Through these recommendations, Milwaukee's lakefront will become a fantastic, world-renowned front door to the city, county, and state.

In planning for the future of the lakefront, we have a tremendous opportunity to do something spectacular for the state of Wisconsin, for Milwaukee County and for the city of Milwaukee – but, most importantly, for our citizens and the visitors to this fantastic resource. The 1989 Lakefront Master Plan stated that this area "is considered to be the most heavily used recreational land in Wisconsin".

Let's get this done right and with a sense of urgency and pride.

# LONG-RANGE LAKEFRONT PLANNING COMMITTEE Vision/Cooperation



#### **APPOINTMENTS/MEMBERS**

Sue Black	Director, Parks, Recreation and Culture, Milwaukee County
Brain Taffora	Director, Economic Development, Milwaukee County
David Drent	Executive Director, War Memorial, Inc.
Daniel Keegan	Director, Milwaukee Art Museum
Michael Cudahy	Board Member Discovery World
Gerry Broderick	Supervisor, 3rd District, Milwaukee County
Erbert Johnson	President/CEO, North Milwaukee State Bank, Business CommunityChair,
William Lynch	Lakefront Development Advisory Commission
Molly Gallagher	Betty Brinn Children's Museum
Rocky Marcoux	Commissioner, Dept. of City Development
Robert Greenstreet	Professor, Dean, UWM
Donald W. Layden, Jr.	Quarles & Brady, LLP, Milwaukee World Festival, Inc.
Nic Kovac	Alderman, 3rd District, City of Milwaukee

By Supervisors Jursik and Broderick

11

14

15 16

17

18

19

20 21

22

23

24

27

28

29

31 32

33

2.0

35 36

38

39

41

42

41

44

45

46

47

48

49 50

51

53 54 55

56 57

58 59 60

66 67 68

69

70 71

72

73

74

75 76

77

78

79

80 81

64 ; and 65

#### A RESOLUTION

Creating the Long Range Lakefront Planning Committee to develop a vision for the lakefront from Veterans Park south to the Interstate 794 interchange, and from Van Buren east to Lake Michigan and planning for O'Donnell Park and the Downtown Transit Center.

WHEREAS, since the failure of a decorative panel on the O'Donnell Park parking structure in June of 2010, much discussion has occurred within the community over the future of O'Donnell Park; and

WHEREAS, because of the physical connection of O'Donnell Park and location on the southwest corner of Michigan Street and Lincoln Memorial Drive, alternative uses for the Downtown Transit Center site have also generated discussion; and

WHEREAS, in addition, the Miwaukee Common Council and Mayor approved a vision to the Downtown Area Comprehensive Plan (Plan) in October of 2010, which includes recommendations for improvements to the lake/nord from Yan Buren Street east to Lake Michigan and specifically at the Downtown Transit Center, O'Donnell Park, and other assets including parkinal and lakebed grant properties; and

WHEREAS, while many of the City of Miwaukee Plan's recommendations have been echoed by various community stakeholders, other stakeholders such as Miwaukee County, desire a greater discussion about the future of the lakefront, particularly as the Plan relates to the Downtown Transit Center and O'Donnell Park; and

WHEREAS, establishment of a long range, lakefront planning committee would provide an open forum for representatives of lakefront stakeholders to create a common vision for the future of the lakefront; now, therefore,

BE IT RESOLVED, the Milwaukee County Board of Supervisors does hereby create the Long Range Lakeford Planning Committee that will develop a common vision for the lakefront from Veterans Park south to the Interstate 794 interchange, and from Van Buren east to Lake Michigan, and

BE IT FURTHER RESOLVED, the Long Range Lakefront Planning Committee shall consider alternative uses of the Downtown Transit Center and O'Domell Park among other future uses of the lakefront and preservation of green space, and

BE IT FURTHER RESOLVED, that the Long Range Lakefront Planning Committee will be comprised of members from the following organizations/agencies as follows:

- Six government officials to be appointed as follows: (1) by the Mayor of the City of Milwaukee. Commissioner of the Department of City Development: or designer, and a representative of the UWM School of Architecture and Utban Planning. (2) by the Common Council President: a member of the Milwaukee Common Council; (3) by the County Executive. Director of the Narks Department (or designee) and Director of Economic Development; and (4) by the County Board Chairman: a member of the County Board.
- Six instruces or the polaric bod appointed as notions: (1) by the County Executive, a representative of the Vira. Memorial Conter, a representative of the Milwaukee Art Museum and a representative of Discovery Work! (2) by the County Board Chairman, a representative of the business community, the chairman of the Lakefront Development Advisory Commission, and a representative of the Bothy Birne Children's Museum; (3) by the Mayor of the City of Milwaukee: a representative of Summerfest.

BE IT FURTHER RESOLVED, that the Long Range Lakefront Planning Committee Anal provide the Menuskee County Board of Supervisors and the Milwaukee Common Council with a final report by December of 2012 that shall include recommendations reparing: (1) site and use of O Donnell Brak and the Downtown Transit Center and (2) the structure for long range planning for the economic development of the lakefront (as defined above), including a usion for current and future stakeholders as well as a long range financial/development implementation plan to realize the agreed upon vision, and


BE IT FURTHER RESOLVED, that the Long Range Lakefront Planning Committee shall provide the Milwaukee County Board of Supervisors and the Milwaukee Countron Council with regular updates as to the Committee's progress; and

BE IT FURTHER RESOLVED, that all appointments to the Committee shall occur within 30 days of adoption of the resolution and that the Parks Director shall serve as the committee chargerson.

JE February 3, 2011

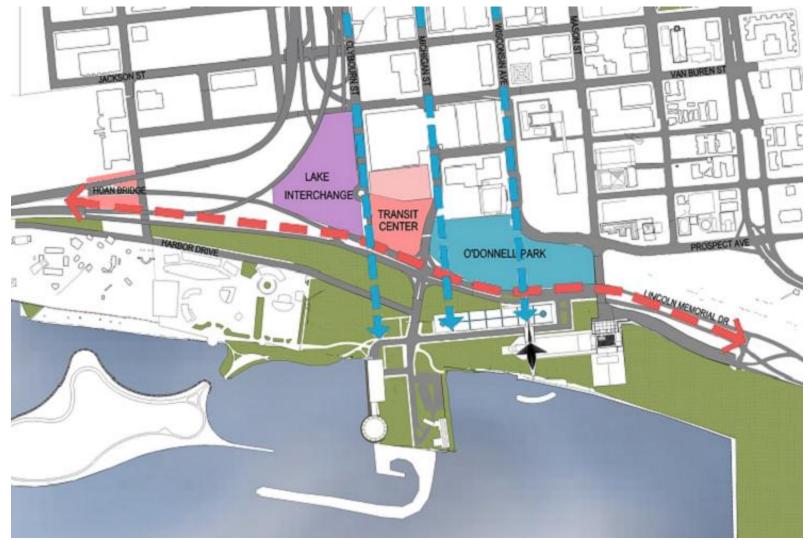
Nonard/Research AnalystelEsch/Lakehont Long Range Planning - Junik doc

# Long-Range Lakefront Committee Report



Milwaukee's World Class Waterfront

# **Downtown Lakefront Land Use**



Areas of consideration include:

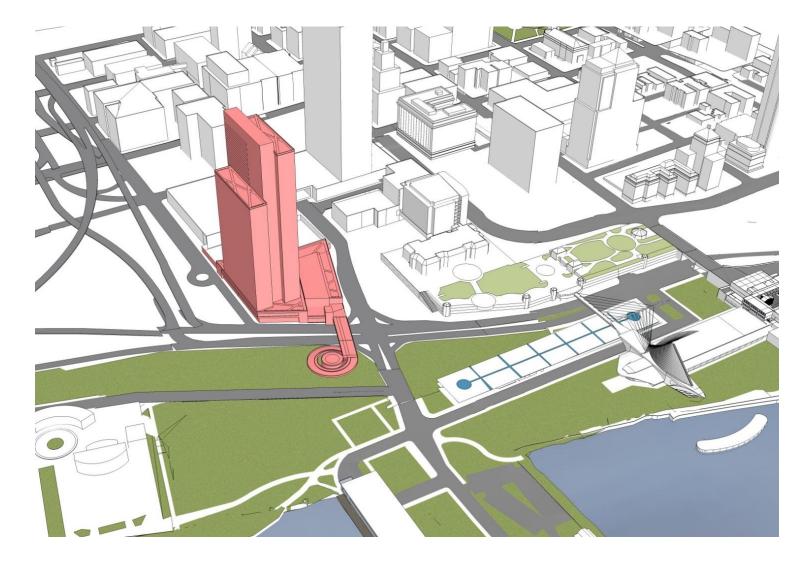
Transit Center, O'Donnell Park, Lakefront Interchange, and Hoan Bridge

# **1.** The redevelopment of the Downtown Transit Center Site



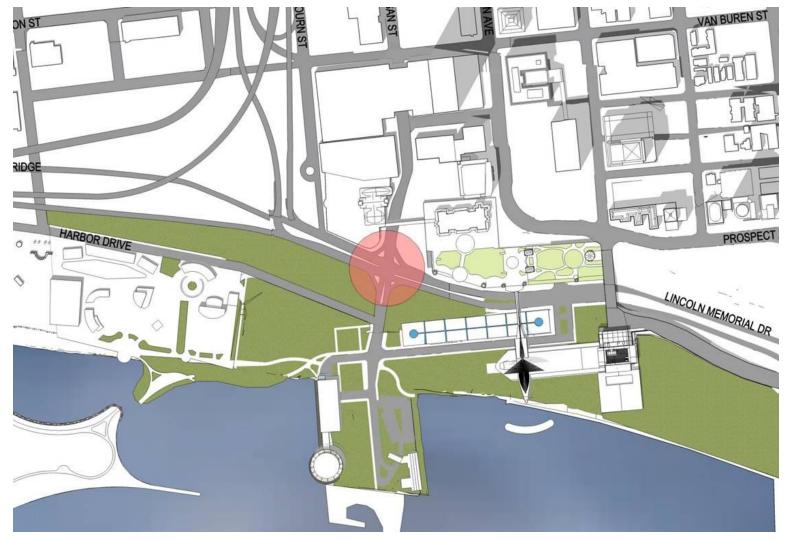
CURRENT

# **1.** The redevelopment of the Downtown Transit Center Site



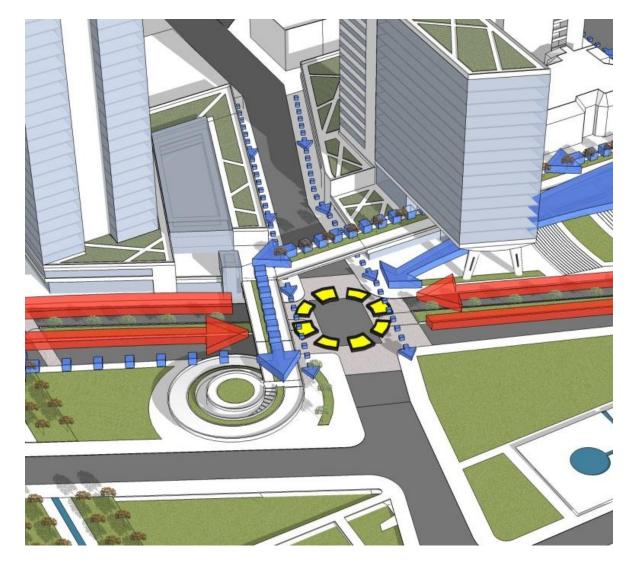
FUTURE

# **2.** The reconfiguration of the Lincoln Memorial Drive/Michigan Street Intersection



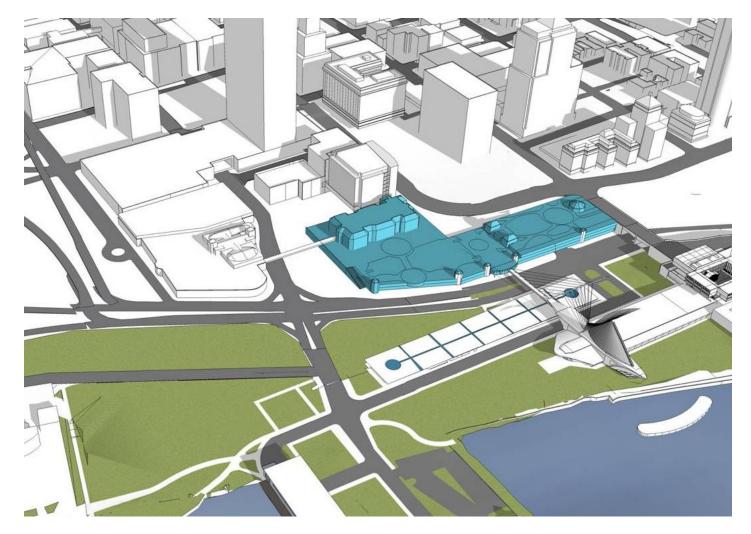
CURRENT






**CIRCULATION DIAGRAM** 

# **3.** The Improvement of O'Donnell Park



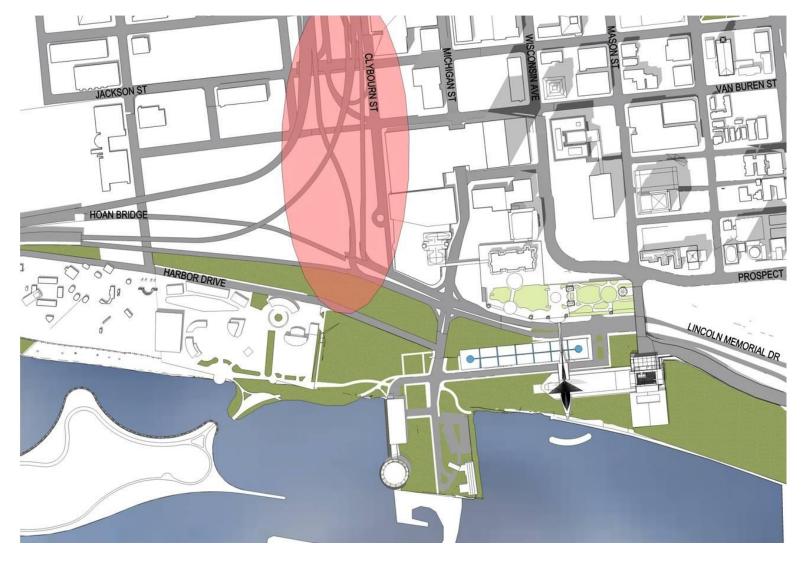
CURRENT

# **3.** The Improvement of O'Donnell Park



#### FUTURE

### 4. The reconfiguration of the Lake Interchange



**CURRENT** 

### 4. The reconfiguration of the Lake Interchange



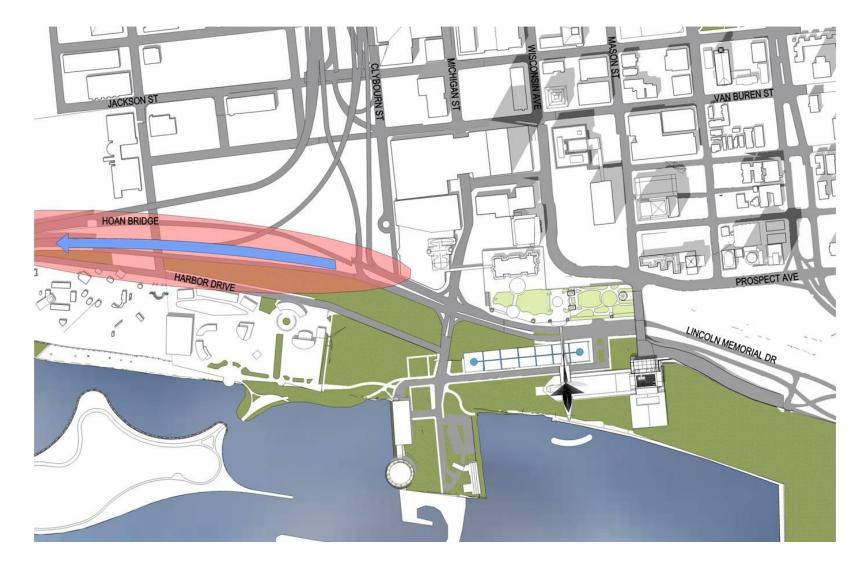
#### FUTURE

# 4. The reconfiguration of the Lake Interchange



**FUTURE Development Site** 

# **5.** The installation of a bicycle/pedestrian lane to the Hoan Bridge



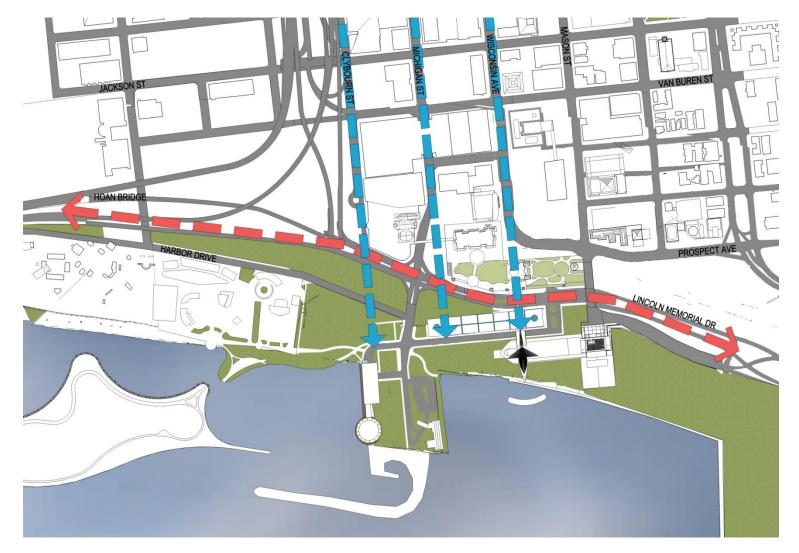
CURRENT

# 5. The installation of a bicycle/pedestrian lane to the Hoan Bridge



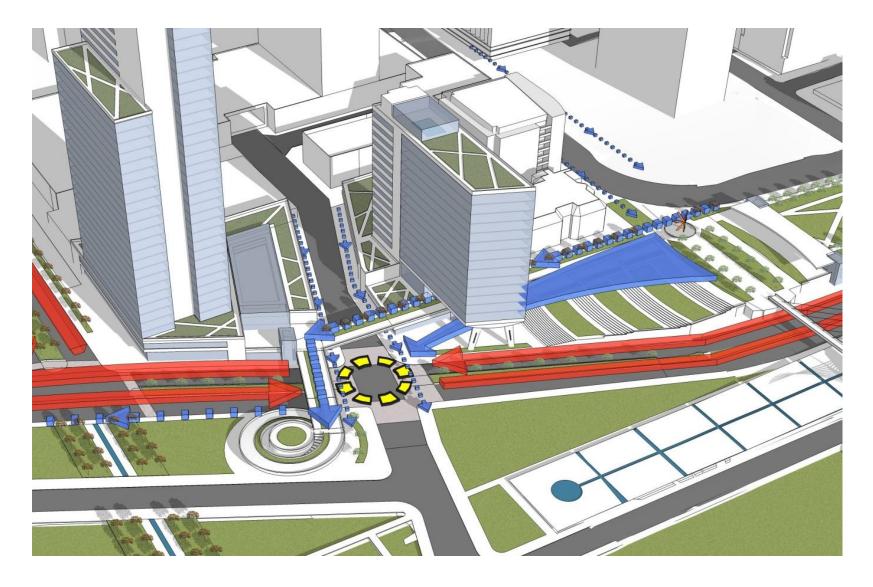
#### FUTURE

# 6. Increased accessibility and connectivity



Access is achieved through visual and physical connections

# 6. Increased accessibility and connectivity



# MILWAUKEE DOWNTOWN LAKEFRONT - CURRENT



# MILWAUKEE DOWNTOWN LAKEFRONT - FUTURE



# MILWAUKEE DOWNTOWN LAKEFRONT - CURRENT



# MILWAUKEE DOWNTOWN LAKEFRONT - FUTURE





