


NORTH SOUTH Transit Enhancement

PROJECT UPDATE

Milwaukee County Transportation and Transit Committee November 1, 2023



BRINGING CONNECT BRT TO 27TH STREET



WHY 27th STREET CONNECTIVITY EMPOWERS COMMUNITY





Investment in **communities** of color

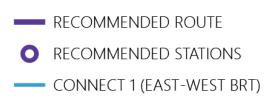


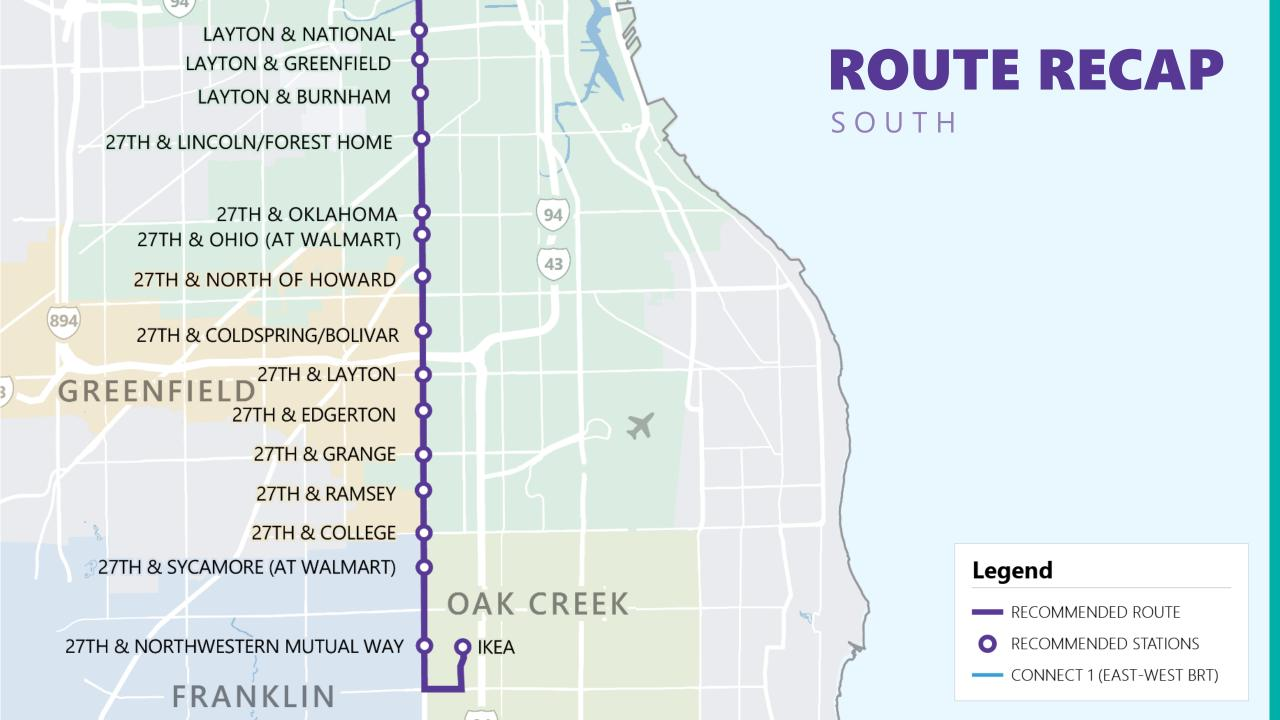
One of MCTS's **most-used** routes Link to **essential** services

ROUTE RECAP NORTH



Legend







BY THE NUMBERS



18 miles



33 stops



Buses arrive every 10 minutes



Transfer to 55% of MCTS routes

PROJECT COST & FUNDING

Capital Cost \$148.15M

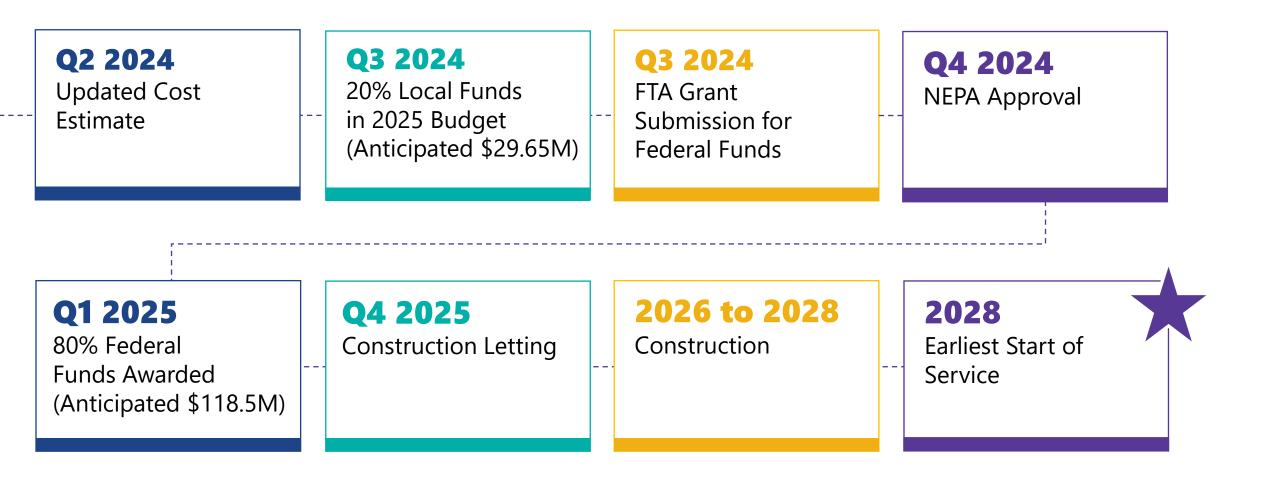
20% Local Funds/ 80% Federal Funds

Operations & Maintenance Cost \$11.5M

Note: Feasibility Study Cost Estimate. Subject to Change.




FUNDING AND APPROVAL MILESTONES



• • •

PROJECT DEVELOPMENT UPDATES



☑ FTA reviewed the Purpose and Need
☑ Initiated WisDOT and municipal coordination
☑ Surveyed the corridor
☑ Initiated design review of guideway and platforms
☑ Began drafting key portions of the environmental document
☑ Began traffic analysis







IN THE COMMUNITY









AS OF SEP 2023

473 Subscribed for Project Updates

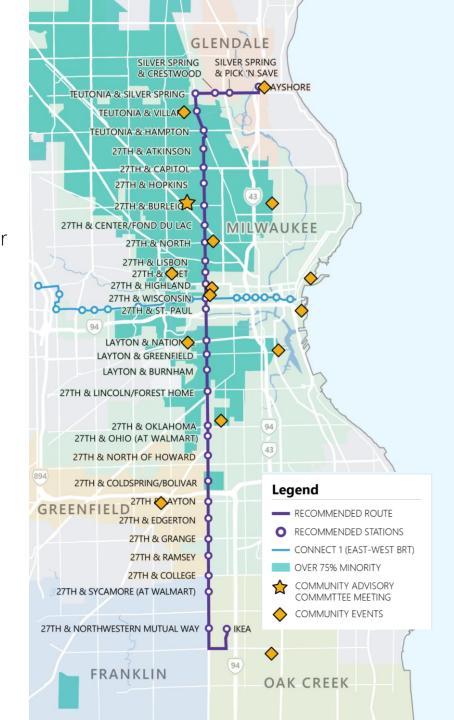
23 Stakeholder Meetings

14 Community Events

WHO WE'VE REACHED

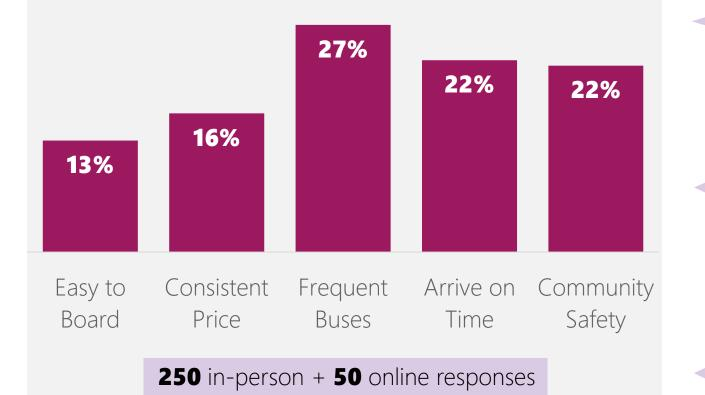
Milwaukee County Federal Transit Association Wisconsin DOT City of Milwaukee City of Glendale City of Greenfield City of Franklin City of Oak Creek African American Chamber Amalgamated Transit Union (ATU) Local 998 Amani United Bublr Century City Triangle Neighborhood Association Franklin Business Park Consortium

Independence First Menomonee Valley Partners Milwaukee Inner-City Congregations Allied for Hope (MICAH) MobiliSE Near West Side Partners Northwest Side CDC Sherman Park Community Association Sierra Club Sixteenth Street Community Health Center South 27th Street BID Southeast Wisconsin Regional Planning Commission (SEWRPC) Southside Organizing Center VIA Villard Avenue BID Vision Forward



WHAT WE'VE HEARD

This project will enhance transit in several ways. WHICH ARE MOST IMPORTANT TO YOU?



"I'm excited about this project."

"We need **more buses**."

"How can this project make 27th Street safer?"

"How will bus-only lanes **impact others** on the road?"

"Any changes to the roadway will need **lots of communication**."

"Keep **street parking** where people need it most."

"What's next? How can we get more BRT for our community?"

PROJECT FEATURES THAT RESONATE



LAST MILE CONNECTION



A Service Of

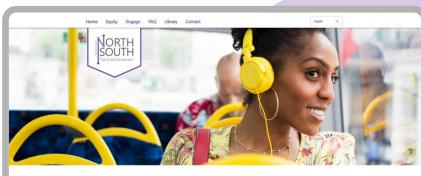




PROJECT DEVELOPMENT NEXT STEPS

- Public meetings
- Community partner program
- Coordination with committees
- Coordination with local governments
- Detailed traffic analysis
- Ongoing development of **NEPA document**
- **Concept design** of guideway and platform locations

FOR MORE INFORMATION





ENHANCING TRANSIT ALONG 27TH STREET Investing in Access and Racial Equity

More risks depend on samid advan the 27th Other control for access to jobs. Inablican and education than most other controls on the Makauka para. To neet this community incompt mobility models that Makauka para and models and the Makauka para para environmental rentex and design process to deploy but regist randot (BRT) service along the 27th Shere controls the service and the Makauka para (Control rente Bill System, COBNECT, Control Rente Control was accommended by the transit enhancement featbility study completed in 2022. Outpeaced will continue to be an important aspect during this next phase of the project, with opportunities for the public to provide input.



Silver Spring & Crestwood & Pick in Save feutonia & Silver Spring Teutonia & Villant **ABOUT THE PROJECT** Teutonia & Hampton By deploying BRT along the 27th Street corridor, the Milwaukee North-South Transit Enhancement project will enhance service for 27th & Atkinson the current MCTS PurpleLine riders and intersect with CONNECT (East-West BRT), the first route in the CONNECT BRT system. The 27th & Burleigh 27th & Center/Fond du Lac 27th & North project would increase frequency, add amenities and serve more community members along the 27th Street corridor. Zhin & Morth Zhin & Lisben Zhin & Lisben Zhin & Senar Zhi RECOMMENDED ROUTE This project is one way Milwaukee County is keeping the commitment to achieving racial equity and social justice made in 27th Street BRT, Boythore to ICEA Layton & National Layton & Greenfield Layton & Bumhan 27th & Lincoln/Forest Home 2019 when the County resolved to advocate for policies that improve health in communities of color. The project will improve access to convenient transportation for jobs, education, healthcare, grocery stores and other essential services—each with a positive impact to health and economic opportunity. 27th & Oklahoma 27th & Ohio (at Walmart) 27th & North of Howard 27th & Coldspring/Bolliar 27th & Lohon 27th & Edgeton 27th & Edgeton 27th & Remay 27th & Remay 27th & College 6 & Sycamore (st Waimart) For more information View the Project Fact Sheet. Watch a <u>Video</u> summarizing the recommended route identified in the feasibility study. Visit the Library for additional project information and reports from the feasibility study. 77% 2-5 27th & Drevel

PROJECT GOALS







www.mkenorthsouth.com

PROJECT CONTACTS

DAVID LOCHER

Manager of Enhanced Transit, Milwaukee County Transit System (414) 343-1727 <u>dlocher@mcts.org</u>

CAROLYN SEBOE

Consultant Project Manager, HNTB (414) 410-6743 <u>cseboe@hntb.com</u>

