## Milwaukee County Parks Park and Open Space Plan

Informational Report, December 2021





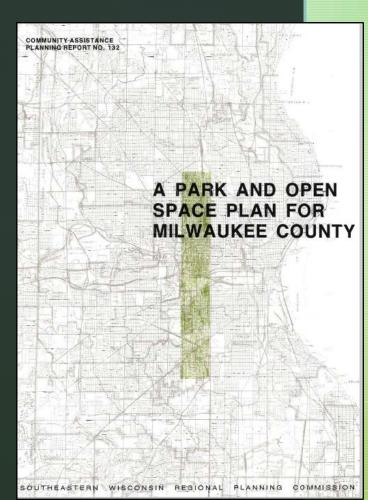
 To identify the existing and future needs for recreational and open space.

• To develop a workable plan that can effectively meet

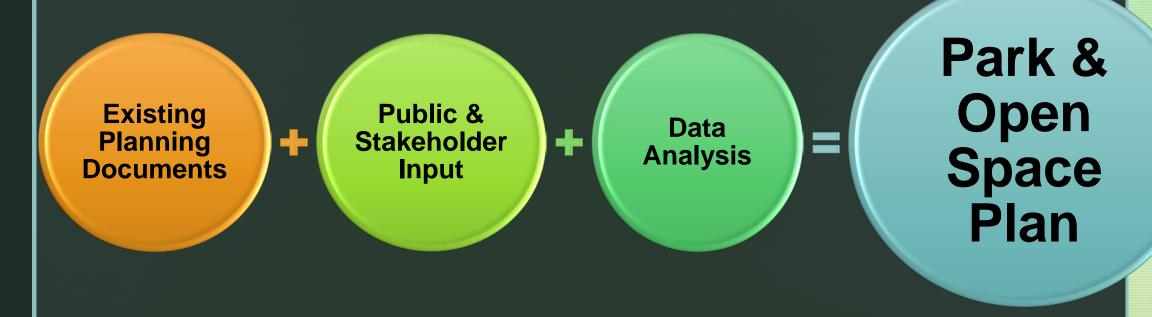
forecasted needs.

 To guide long-term park management, maintenance, and development.

 To fulfill federal and state grant eligibility requirements for park system projects. Mke Cnty Parks' current plan was completed in 1991.



With technical assistance from SEWRPC, PROS Consulting, P3 Consulting, and ETC Institute:



\*Milwaukee County Board Adoption by Resolution

Chapter 1 – System history, plan purpose, project methodology Chapter 2 –
Existing resident population, land use patterns, and natural resource base of the County

Chapter 3 –
Information on
existing park
sites and
facilities and
open space
lands within the
County

Chapter 4 – A
framework for plan
development,
summaries of
existing reports and
public input
opportunities


## Chapter 5 -

Level of service;
preservation,
acquisition &
development goals;
analysis of park and
open space needs

Chapter 6 – A
recommended park
and open space
plan that identifies
the actions required
to carry out the
recommended plan

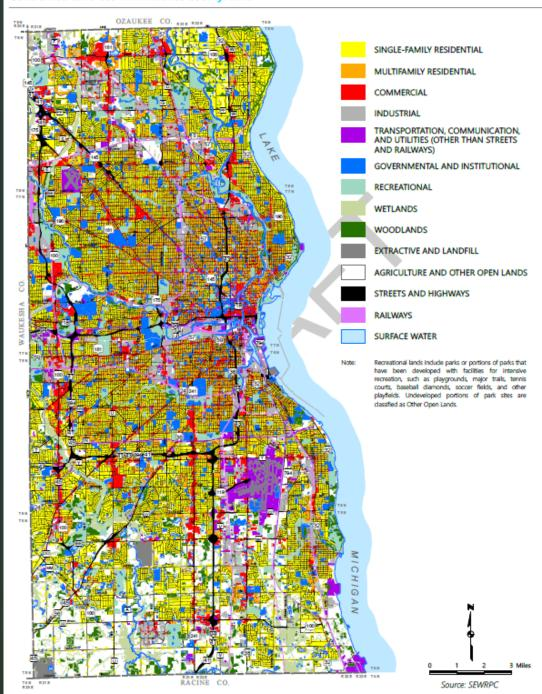
The Milwaukee County Park System began with the establishment of the Milwaukee County Park

Commission in 1907. That Commission envisioned and developed a park system composed of a series greenways and parks encircling the County. The County Park Commission proposed connecting existing parks within the City of Milwaukee to outlying areas, which were selected based upon the active and passive recreational opportunities offered by, and the aesthetic appeal of, the landscape. This expansion of the park system was envisioned as an opportune means to accommodate residential growth.

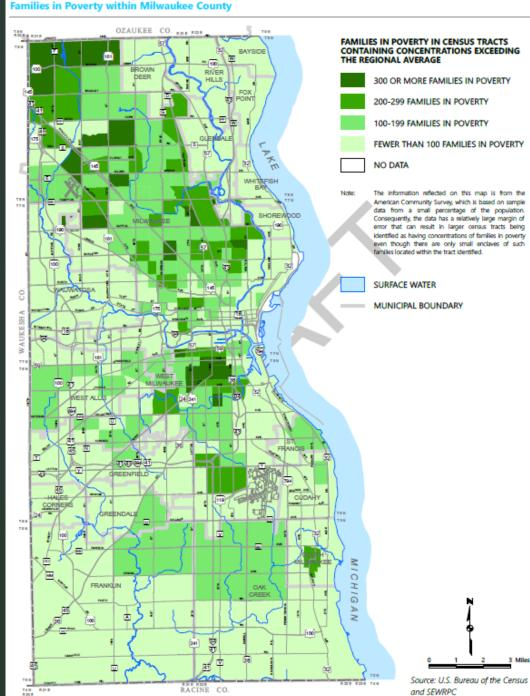


Map 2.1 Historical Urban Growth in Milwaukee County: 1850-2010 1990 SHOREWOOD 2000 SURFACE WATER The 2020 land use inventory, which will form the basis for historical urban growth in 2020, was underway as this report was being prepared. RACINE CO. Source: SEWRPC

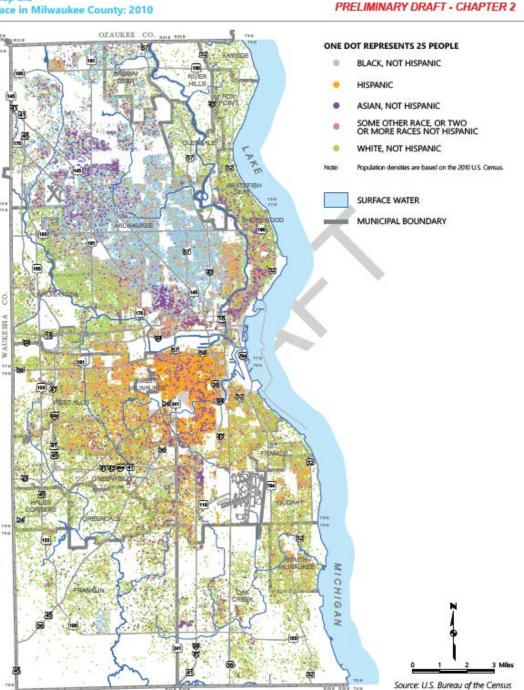
Map 2.4 Generalized Land Use in Milwaukee County: 2010



Map 2.3



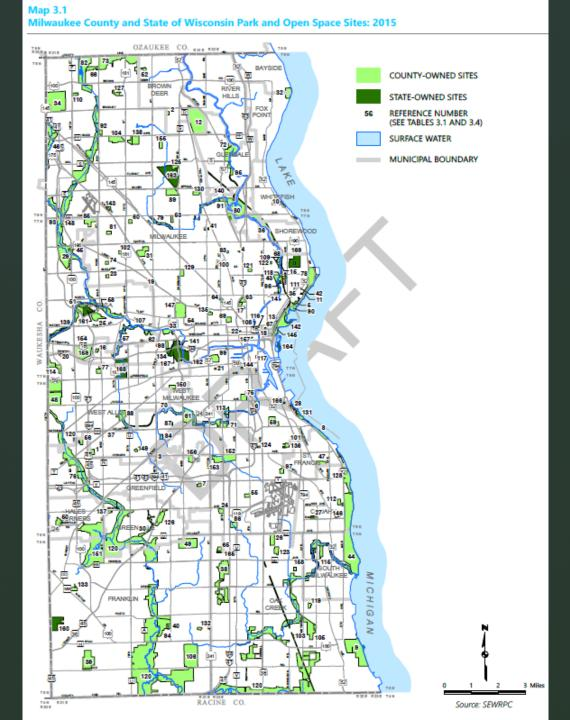
Map 2.2 Race in Milwaukee County: 2010



and SEWRPC

RACINE CO.

Sites Park Conditions



- Milwaukee County owns 157 park and open space sites, which collectively encompass 15,316 acres, or about 10 percent of the total area of the **County**
- The State of Wisconsin or special purpose district established by the State owns a total of 10 park and open space sites, encompassing 888 acres, or less than 1 percent of the total area of the County
- Local units of government and school districts own 486 park and open space sites, encompassing 3,371 acres, or about 2 percent of the total area of the County.

Focus Group Meetings

Community Workshops

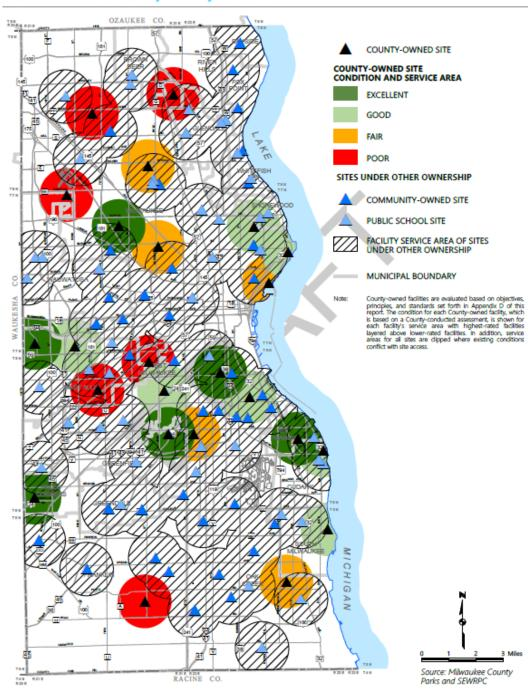
Plan Adoption

Household Survey

Online Survey

	Service	Inventory by Ownership (number of facilities)			
Outdoor Recreational Facility	Radius (miles)	County- Owned	Municipally Owned	School- Owned	Total
Basketball Court <sup>f</sup>	0.5	83	169	660	912
Disc Golf <sup>9</sup>	10.0	8	1		9
Dog Park <sup>g</sup>	5.0	6	1		7
Golf-Regulation	10.0	10			10
Golf-Par 3	نـ۔	5			5
Multi-Purpose Field	2.0	36	17	30	83
Outdoor Swimming - Deep Well Pool/Aquatic Center <sup>9</sup>	3.0	14	2		16
Outdoor Swimming - Wading Pool/Splash Pad <sup>g</sup>	3.0	42	8	1	51
Playground	0.5	114	126	244	484
Picnic Area	4.0	149	9	-	158
Picnic Tables	0.5-1.0	2,633	440		3,073
Sand Volleyball	2.0	52	17	3	72
Skate Park <sup>g</sup>	5.0		4		4
Soccer Field	2.0	60	47	168	275
Regulation Baseball	2.0	19	20	17	56
Regulation Softball	1.0	55	83	87	225
Tennis	1.0	81	135	203	419

Map 5.17
Areas Within Milwaukee County Served by a Tennis Court



Protection of Environmental Corridors and Isolated Natural Resource Areas in Milwaukee County: 2050 **Existing Public Interest Ownership** of Open Space Lands Federal, State, County, Local, NonProfit Conservation Organization, School or Other Public District, or Compatible Private Outdoor Recreation or Open Space Sites Lands Under Conservation Easement Proposed Public Interest Ownership of Open Space Lands City, Village, Town, Special Purpose District Nonprofit Conservation Organization Open Space Lands to be Protected by Public Land Use Regulation Planned Primary Environmental Corridor (2010) Planned Secondary Environmental Corridor (2010) Planned Isolated Natural Resource Area (2010) Municipal Boundary

Source: SEWRPC

- Recommendation 1.1: Preserve primary environmental corridors.
- Recommendation 1.2: Preserve secondary environmental corridors and isolated natural resource areas.
- <u>Recommendation 1.3:</u> Protect natural areas and critical species habitat sites.
- <u>Recommendation 1.4:</u> Protect significant geological sites.
- Recommendation 1.5: Promote WDNR's acquisition of lands within project boundaries.
- Recommendation 1.6: Maintain and improve as necessary existing Countyowned parks and outdoor recreation sites.
- Recommendation 1.7: Refine and update cost estimates for meeting park and open space site and facility needs and addressing deferred maintenance.

Recommended Recreational Trail Network for Milwaukee County EXISTING COUNTY-OWNED PARK AND OPEN SPACE SITE ROPOSED COUNTY ACQUISITION SURFACE WATER MUNICIPAL BOUNDARY Source: Milwaukee County Parks and SEWRPC

- Recommendation 1.8: Explore alternate means of using or managing Countyowned park and open space sites.
- Recommendation 1.9: Complete planned development of regional parks within existing County owned sites.
- Recommendation 1.10: Complete planned development of community parks on existing County-owned lands.
- Recommendation 1.11: Develop needed neighborhood parks where appropriate sites have already been acquired by the County.
- Recommendation 1.12: Continue to develop a recreational trail network within the County to promote the establishment of County- and Regionwide trail systems.



- Recommendation 1.13: Work with Ozaukee County to identify, acquire, and develop a public access site providing recreational boat launch facilities within a harbor of refuge along Lake Michigan.
- Recommendation 1.14: Continue to develop a water trail system on canoeable rivers and along Lake Michigan that connects to water trails in adjacent counties.
- Recommendation 1.15: Continue to work with local governments to promote the development of recreational sites and facilities.

## Milwaukee County Parks Park and Open Space Plan

Informational Report, December 2021

Action Item, January 2022



